

NOTES ON GEOGRAPHIC DISTRIBUTION

Check List 16 (2): 457–460 https://doi.org/10.15560/16.2.457



# New record of *Hydrodynastes gigas* (Duméril, Bibron & Duméril, 1854) (Serpentes, Dipsadinae) in northeastern Brazil

Daniel Luiz dos Santos Junior, Raul Fernandes Dantas Sales, Jaqueiuto da Silva Jorge, Eliza Maria Xavier Freire

Universidade Federal do Rio Grande do Norte, Centro de Biociências, Departamento de Botânica e Zoologia, Laboratório de Herpetologia, Campus Universitário, Lagoa Nova, 59078-970, Natal, RN, Brazil.

Corresponding author: Raul Fernandes Dantas Sales, raulsales 17@gmail.com

#### Abstract

 $\odot$ 

The first record of *Hydrodynastes gigas* is reported from Rio Grande do Norte, the northeasternmost state of Brazil. The new record extends this species' known geographic distribution by 796 km southeast and 173 km north from the nearest previously known localities. The new record is from an estuary, with semi-deciduous forests, mangroves, and sand dunes, in the Atlantic Forest. This is the fifth known occurrence of *H. gigas* in the Northeast Region of Brazil.

### Keywords

Atlantic Forest, range extension, Rio Grande do Norte, snake, South America.

Academic editor: Ross MacCulloch | Received 25 February 2020 | Accepted 1 April 2020 | Published 17 April 2020

Citation: Santos-Junior DL, Sales RFD, Jorge JS, Freire EMX (2020) New record of *Hydrodynastes gigas* (Duméril, Bibron & Duméril, 1854) (Serpentes, Dipsadinae) in northeastern Brazil. Check List 16 (2): 457–460. https://doi.org/10.15560/16.2.457

### Introduction

The genus Hydrodynastes Fitzinger, 1843 is distributed throughout South America and currently comprises three species. They are Hydrodynastes bicinctus (Herrmann, 1804), known from Brazil (type locality: Novo Progresso, Pará), Colombia, French Guiana, Guyana, Venezuela and Suriname (Murta-Fonseca et al. 2015; Nogueira et al. 2019); Hydrodynastes gigas (Duméril, Bibron & Duméril, 1854), known from Argentina (type locality: Corrientes), Brazil, Paraguay, Peru, French Guiana, Bolivia and Venezuela (Murta-Fonseca et al. 2015; Nogueira et al. 2019); and Hydrodynastes melanogigas Franco, Fernandes & Bentim, 2007, endemic to Brazil (type locality: Palmas, Tocantins) and restricted to the northern Cerrado (Nogueira et al. 2019). Snakes of this genus have preocular and subocular scales, supralabials not in contact with the orbit, the anal plate entire, the rostral scale not modified, internasal scales two, chinshields in two or more pairs, and dorsal scales in odd numbered rows with reduction (Franco et al. 2007; Silva Jr et al. 2012). Snakes of the genus *Hydrodynastes* are semi-aquatic and feed mostly on frogs, fishes, mammals, and other snakes (Strüssmann and Sazima 1993; López and Giraudo 2004; Giraudo et al. 2014).

Hydrodynastes gigas is widely distributed in Brazil, occurring in the Amazonia, Cerrado, Pantanal, Atlantic Forest, and Pampas ecoregions (Nogueira et al. 2019; named "biomes" by IBGE 2019). In the Northeast Region of Brazil, only four records, from the states of Maranhão, Piauí, and Paraíba, are published (Nogueira et al. 2019; Fig. 1). In this study, we report the first record of H. gigas in Rio Grande do Norte (RN), the northeast-ernmost state of Brazil, which extends the known geographic distribution of this species.

458 Check List 16 (2)

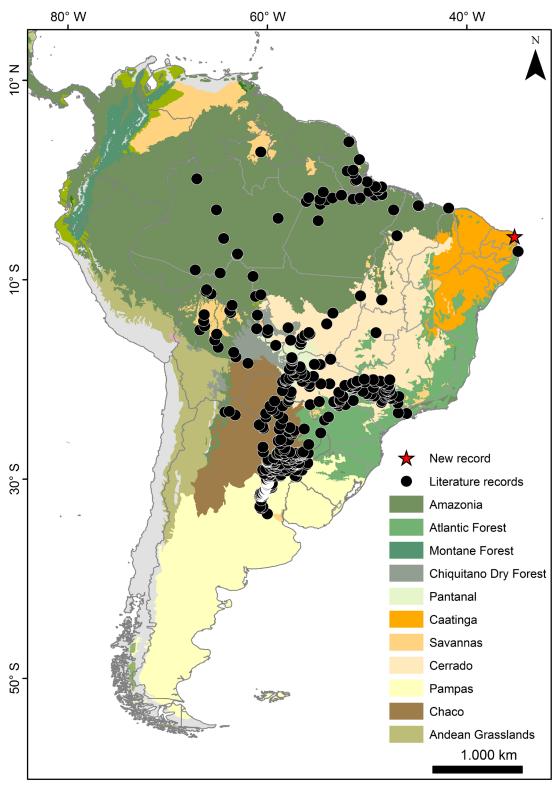


Figure 1. Geographic distribution of Hydrodynastes gigas, including the new record. Literature records based on Nogueira et al. (2019).

### Methods

A specimen of *Hydrodynastes gigas* was killed by local residents and brought by a researcher colleague to the Herpetology Lab of the Federal University of Rio Grande do Norte (UFRN). The specimen was identified by color pattern, morphometry, and pholidosis. It was compared to information published by Franco et al. (2007) and Murta-Fonseca et al. (2015). We took body

measurements (snout-vent length, SVL; tail length, TL; head length from tip of snout to quadrate articulation, HW) to the nearest millimeter with a flexible ruler. We counted the number of anterior, midbody, and posterior rows of dorsal scales, the number of ventral, subcaudal, supralabial, and infralabial scales, determined the presence and number of internasal, subocular, preocular, postocular scales, and pairs of chinshields, and checked for the presence of apical pits in the dorsal scales (Franco

et al. 2007). Our description of the color pattern is based on photographic records of the specimen prior to preservation. The sex was determined by the eversion of hemipenis during fixation.

### Results

# Hydrodynastes gigas (Duméril, Bibron & Duméril, 1854)

New record (Fig. 1). UFRN 5584. BRAZIL • 1 adult ♂ (Figs 2, 3); Rio Grande do Norte state, Extremoz municipality, Graçandu beach; 05.644°S, 035.222°W; 4 m a.s.l.; 2 Nov. 2019; Marcel Medeiros leg.; found in residential area near a body of freshwater (Pitangui lagoon).


Identification. Dorsum creamy-brown with saddle-like black blotches (Fig. 2A); venter creamy-white with black dots in three longitudinal rows (Fig. 2B). Head brown with a black postocular stripe extending posteriorly to first dorsal blotch but not extending ventrally to gular region (Fig. 2A, D). SVL 783 mm, TL 237 mm, HL 39 mm. Dorsal scales smooth, in 19-19-15 rows, apical pits present on some dorsal scales, these scales scattered uniformly on the body (Fig. 2C), ventrals 157, subcaudals 78, supralabials eight (Fig. 2D, Fig. 3), infralabials 10, anteriormost six contacting chinshields (Fig. 2D), five gular scale rows between first ventral and infralabials (Fig. 2D), internasals two (Fig. 3), postoculars three (Fig. 3), preocular single (Fig. 3), postoculars two (Fig. 3),

chinshields in three pairs (Fig. 2D), prediastemal maxillary teeth 13, enlarged postdiastemal teeth two. Color pattern, morphometry, and pholidosis match the diagnosis of *H. gigas* by Franco et al. (2007) and Murta-Fonseca et al. (2015), except for the slightly fewer number of prediastemal teeth (13 in our specimen; 14–17 recorded by Franco et al. 2007).

### Discussion

Our new record extends the geographic distribution of Hydrodynastes gigas 796 km southeast and 173 km north from the nearest previously known localities, at Ilha Grande, Piauí state, and João Pessoa, Paraíba state, respectively. The new record is only the fifth record for H. gigas in the Northeast Region of Brazil. Nogueira et al. (2019) provided a voucher-based range map for H. gigas, based on 1594 specimens, most of them from Amazonia, Cerrado, and Chaco ecoregions (Fig. 1). Our new record was collected in an urban setting near the estuary of the Ceará-Mirim River in Rio Grande do Norte, within the Atlantic Forest. The estuary has semi-deciduous forest, mangrove, and sand dune environments and, in recent years, has experienced an accelerated growth in human impacts, mainly from tourism and shrimp farming (Soares 2010).

Hydrodynastes gigas also occurs in the Atlantic Forest of Paraíba state, immediately south of Rio Grande do Norte (Fig. 1). This species is semi-aquatic and mainly



**Figure 2.** *Hydrodynastes gigas*, UFRN 5584 (SVL = 783 mm), prior to fixation. **A.** Dorsal view. **B.** Ventral view. **C.** Close view of dorsal scales, showing presence of apical pits in some scales (red arrow). **D.** Lateral view of the head.

460 Check List 16 (2)

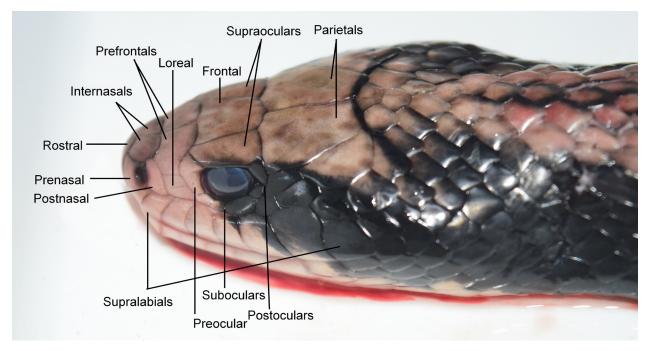


Figure 3. Close view of the head of Hydrodynastes gigas (UFRN 5584), showing the dorsal and lateral cephalic scales.

occurs in floodplains of large rivers, estuaries, and artificial wetlands (Giraudo et al. 2014). It is possible that the coastal, northeastern Brazilian populations may be connected to Amazonian populations via watersheds of the Caatinga ecoregion. Although *H. gigas* has not been reported for the Caatinga (Guedes et al. 2014; Nogueira et al. 2019), sampling gaps still exist in this ecoregion.

## Acknowledgements

RS thanks the Coordenação de Aperfeiçoamento de Pessoal de Nível Superior for the post-doctoral scholarship (PNPD/CAPES, process 88882.305978/2018-01). DSJ and EF thank the Conselho Nacional de Desenvolvimento Científico e Tecnológico (CNPq) for the research scholarships (process 142961/2019-1 and 313661/2017-0, respectively).

### Authors' Contributions

DLSJ photographed the specimen and described the color pattern, morphometry, and pholidosis of the specimen; RFDS prepared the distribution map; JSJ identified the specimen; all authors co-wrote and reviewed the manuscript.

### References

Franco FL, Fernandes DS, Bentim BM (2007) A new species of *Hydrodynastes* Fitzinger, 1843 from central Brazil (Serpentes: Colubridae: Xenodontinae). Zootaxa 1613: 57–65. https://doi.org/10.11646/zootaxa.1613.1.4

Giraudo AR, Arzamendia V, Bellini GP, Bessa CA, Constanzo MB (2014) Ecología de una gran serpiente sudamericana, *Hydrodyn*-

astes gigas (Serpentes: Dipsadidae). Revista Mexicana de Biodiversidad 85: 1206–1216. https://doi.org/10.7550/rmb.43765

Guedes TB, Nogueira C, Marques OAV (2014) Diversity, natural history, and geographic distribution of snakes in the Caatinga, northeastern Brazil. Zootaxa 3863: 1–93. https://doi.org/10.11646/ zootaxa.3863.1.1

IBGE (2019) Biomas e Sistema costeiro-marinho do Brasil: compatível com a escala 1:250 000. Instituto Brasileiro de Geografia e Estatística, Rio de Janeiro, 161 pp.

López MS, Giraudo AR (2004) Diet of the large water snake Hydrodynastes gigas (Colubridae) from northeast Argentina. Amphibia-Reptilia 25: 178–184. https://doi.org/10.1163/1568538041231148

Murta-Fonseca RA, Franco FL, Fernandes DS (2015) Taxonomic status and morphological variation of *Hydrodynastes bicinctus* (Hermann, 1804) (Serpentes: Dipsadidae). Zootaxa 4007: 63–81. https://doi.org/10.11646/zootaxa.4007.1.4

Nogueira CC, Argôlo AJS, Arzaendia V, Azevedo JA, Barbo FE, Bérnils, Bolochio BE, Borges-Martins M, Brasil-Godinho M, Braz H, Buononato MA, Cisneros-Heredia DF, Colli GR, Costa HC, Franco FL, Giraudo A, Gonzalez RC, Guedes T, Hoogmoed MS, Marques OAV, Montingelli GG, Passos P, Prudente ALC, Rivas GA, Sanchez PM, Serrano FC, Silva Jr. NJ, Strüsssmann C, Vieira-Alencar JP, Zaher H, Sawaya RJ, Martins M (2019) Atlas of Brazilian snakes: verified point-locality maps to mitigate the Wallacean shortfall in a megadiverse snake fauna. South American Journal of Herpetology 14 (Special Issue 1): 1–274. https://doi.org/10.2994/SAJH-D-19-00120.1

Silva Jr. NJ, Hamdan B, Tonial IJ, Silva LR, Cintra CED (2012) *Hydrodynastes melanogigas* Franco, Fernandes and Bentim, 2007 (Squamata: Serpentes: Colubridae): range extension and new state record. Check List 8 (4): 813–814. https://doi.org/10.15560/8.4.813

Soares IA (2010) Análise da degradação ambiental das áreas de preservação permanente localizadas no estuário do rio Cearámirim/RN. Master dissertation, Universidade Federal do Rio Grande do Norte, 97 pp.

Strüssmann C, Sazima I (1993) The snake assemblage of the Pantanal at Poconé, western Brazil: composition and ecological summary. Studies on Neotropical Fauna and Environment 28: 157–168. https://doi.org/10.1080/01650529309360900